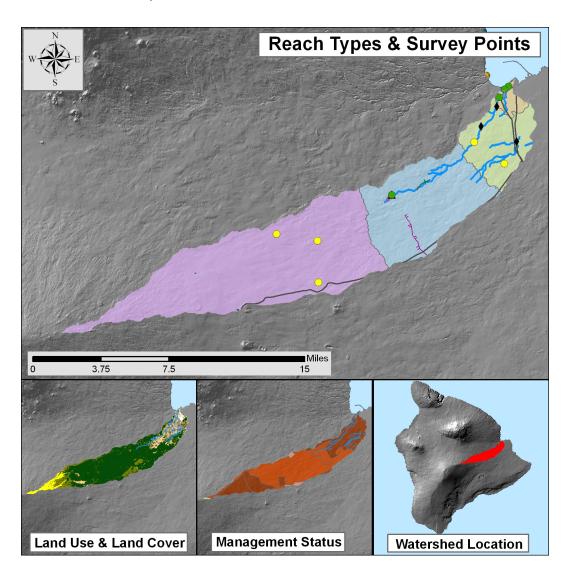
Wailoa River, Hawai'i



WATERSHED FEATURES

Wailoa River watershed occurs on the island of Hawai'i. The Hawaiian meaning of the name is "long water". The area of the watershed is 98.6 square mi (255.4 square km), with maximum elevation of 9724 ft (2964 m). The watershed's DAR cluster code is not yet determined. The percent of the watershed in the different land use districts is as follows: 20.4% agricultural, 70.9% conservation, 0% rural, and 8.7% urban.

Land Stewardship: Percentage of the land in the watershed managed or controlled by the corresponding agency or entity. Note that this is not necessarily ownership.

<u>Military</u>	<u>Federal</u>	<u>State</u>	<u>OHA</u>	County	Nature Conservancy	Other Private
0.0	0.3	71.2	0.0	0.0	0.0	28.4

Land Management Status: Percentage of the watershed in the categories of biodiversity protection and management created by the Hawaii GAP program.

Permanent Biodiversity	Managed for Multiple	Protected but	
<u>Protection</u>	<u>Uses</u>	<u>Unmanaged</u>	<u>Unprotected</u>
0.3	1.7	56.5	41.4

Land Use: Areas of the various categories of land use. These data are based on NOAA C-CAP remote sensing project.

	<u>Percent</u>	Square mi	Square km
High Intensity Developed	1.2	1.21	3.13
Low Intensity Developed	2.7	2.64	6.85
Cultivated	0.5	0.50	1.30
Grassland	7.8	7.74	20.05
Scrub/Shrub	14.6	14.43	37.37
Evergreen Forest	67.7	66.80	173.02
Palustrine Forested	0.0	0.00	0.00
Palustrine Scrub/Shrub	0.0	0.00	0.00
Palustrine Emergent	0.0	0.00	0.00
Estuarine Forested	0.0	0.00	0.00
Bare Land	5.3	5.23	13.55
Unconsolidated Shoreline	0.0	0.00	0.00
Water	0.1	0.05	0.13
Unclassified	0.0	0.00	0.00

STREAM FEATURES

Wailoa River is a perennial stream. Total stream length is 25.2 mi (40.6 km). The terminal stream order is 3.

Reach Type Percentages: The percentage of the stream's channel length in each of the reach type categories.

<u>Estuary</u>	Lower	Middle	<u>Upper</u>	<u>Headwaters</u>
4.2	6.3	54.1	35.3	0.0

The following stream(s) occur in the watershed:

flood channel Ka'ahakini Waiākea Wailoa

BIOTIC SAMPLING EFFORT

Biotic samples were gathered in the following year(s):

1968 1992 1994 1997 2001

Distribution of Biotic Sampling: The number of survey locations that were sampled in the various reach types.

Survey type	<u>Estuary</u>	Lower	<u>Middle</u>	<u>Upper</u>	<u>Headwaters</u>
Damselfly Surveys	0	0	2	0	2
Published Report	3	1	0	1	0

BIOTA INFORMATION

Species List

Native Species Native Species

Crustaceans Fish	Macrobrachium grandimanus Insects Awaous guamensis Eleotris sandwicensis Lentipes concolor		Megalagrion blackburni Megalagrion calliphya Megalagrion hawaiiense Megalagrion xanthomelas		
	Sicyopterus stimpsoni				
	Stenogobius hawaiiensis				
Worms	Myzobdella lugubris				

Introduced Species

Worms

Fish Cyprinus carpio

Poecilia sphenops Xiphophorus helleri Ascocotyle tenuicollis

Bothriocephalus acheilognathi

Camallanus cotti Cystobranchus sp.

Species Distributions: Presence (P) of species in different stream reaches.

Scientific Name	Status	Estuary	Lower	Middle	Upper	<u>Headwaters</u>
Macrobrachium grandimanus	Endemic	<u></u>	P			
Eleotris sandwicensis	Endemic		Р			
Lentipes concolor	Endemic	Р				
Sicyopterus stimpsoni	Endemic		Р			
Stenogobius hawaiiensis	Endemic		Р			
Megalagrion blackburni	Endemic			Р		
Megalagrion calliphya	Endemic					Р
Megalagrion hawaiiense	Endemic					Р
Megalagrion xanthomelas	Endemic			Р		
Awaous guamensis	Indigenous	Р	Р			
Cyprinus carpio	Introduced		Р			
Poecilia sphenops	Introduced		Р			
Xiphophorus helleri	Introduced		Р			

HISTORIC RANKINGS

Historic Rankings: These are rankings of streams from historical studies. "Yes" means the stream was considered worthy of protection by that method. Some methods include non-biotic data in their determination. See Atlas Key for details.

Multi-Attribute Prioritization of Streams - Potential Heritage Streams (1998): No Hawaii Stream Assessment Rank (1990): Substantial U.S. Fish and Wildlife Service High Quality Stream (1988): No The Nature Conservancy- Priority Aquatic Sites (1985): No National Park Service - Nationwide Rivers Inventory (1982): No

Current DAR Decision Rule Status: The following criteria are used by DAR to consider the biotic importance of streams. "Yes" means that watershed has that quality.

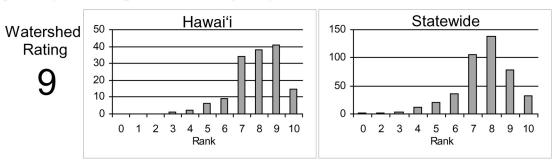
Native Insect Diversity > 19 spp.	Native Macrofauna <u>Diversity > 5 spp.</u>	Absence of Priority 1 Introduced
Yes	Yes	No
Abundance of Any Native Species	Presence of Candidate Endangered Species	Endangered Newcomb's <u>Snail Habitat</u>
Yes	Yes	No

CURRENT WATERSHED AND STREAM RATINGS

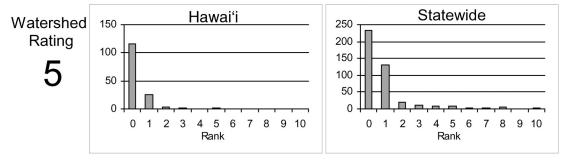
The current watershed and stream ratings are based on the data contained in the DAR Aquatic Surveys Database. The ratings provide the score for the individual watershed or stream, the distribution of ratings for that island, and the distribution of ratings statewide. This allows a better understanding of the meaning of a particular ranking and how it compares to other streams. The ratings are standardized to range from 0 to 10 (0 is lowest and 10 is highest rating) for each variable and the totals are also standardized so that the rating is not the average of each component rating. These ratings are subject to change as more data are entered into the DAR Aquatic Surveys Database and can be automatically recalculated as the data improve. In addition to the ratings, we have also provided an estimate of the confidence level of the ratings. This is called rating strength. The higher the rating strength the more likely the data and rankings represent the actual condition of the watershed, stream, and aquatic biota.

WATERSHED RATING: Wailoa River, Hawai'i

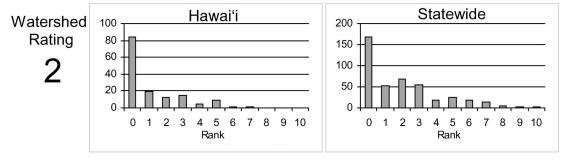
<u>Land Cover Rating</u>: Rating is based on a scoring sytem where in general forested lands score positively and developed lands score negatively.



<u>Shallow Waters Rating</u>: Rating is based on a combination of the extent of estuarine and shallow marine areas associated with the watershed and stream.

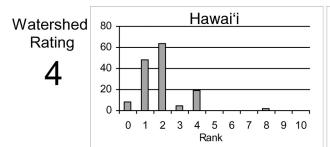


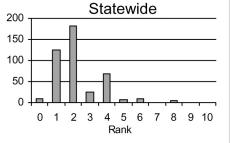
<u>Stewardship Rating</u>: Rating is based on a scoring system where higher levels of land and biodiversity protection within the watershed score positively.



WATERSHED RATING (Cont): Wailoa River, Hawai'i

<u>Size Rating</u>: Rating is based on the watershed area and total stream length. Larger watersheds and streams score more positively.

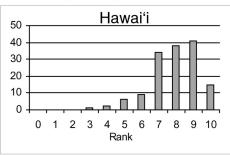


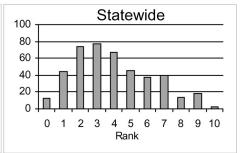


Wetness Rating: Rating is based on the average annual rainfall within the watershed. Higher rainfall totals score more positively.

Watershed Rating

6

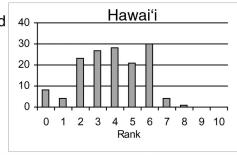


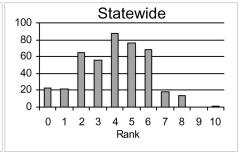


<u>Reach Diversity Rating</u>: Rating is based on the types and amounts of different stream reaches available in the watershed. More area in different reach types score more positively.

Watershed Rating

7

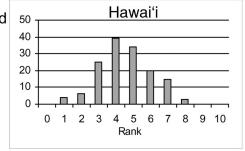


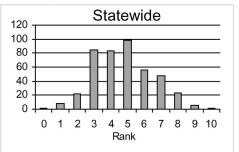


<u>Total Watershed Rating</u>: Rating is based on combination of <u>Land Cover Rating</u>, <u>Shallow</u> <u>Waters Rating</u>, <u>Stewardship Rating</u>, <u>Size Rating</u>, <u>Wetness Rating</u>, and <u>Reach Diversity Rating</u>.

Watershed Rating

8



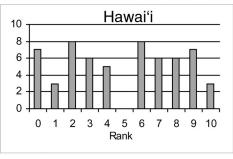


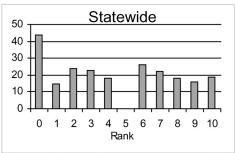
BIOLOGICAL RATING: Wailoa River, Hawai'i

<u>Native Species Rating</u>: Rating is based on the number of native species observed in the watershed.

Stream Rating

9

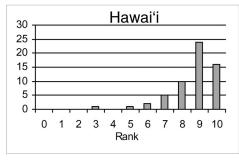


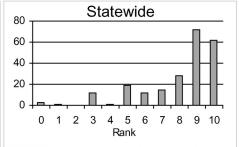


<u>Introduced Genera Rating</u>: Rating is based on the number of introduced genera observed in the watershed.

Stream Rating

3

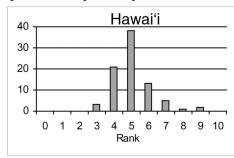


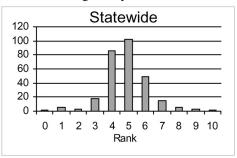


<u>All Species' Score Rating:</u> Rating is based on the Hawaii Stream Assessment scoring system where native species score positively and introduced species score negatively.

Stream Rating

3

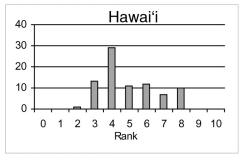


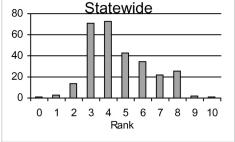


<u>Total Biological Rating</u>: Rating is the combination of the <u>Native Species Rating</u>, <u>Introduced Genera Rating</u>, and the <u>All Species' Score Rating</u>.

Stream Rating

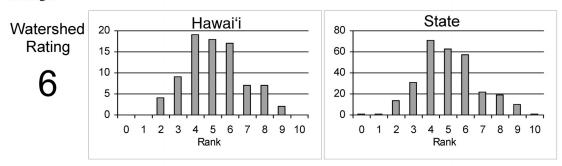
4





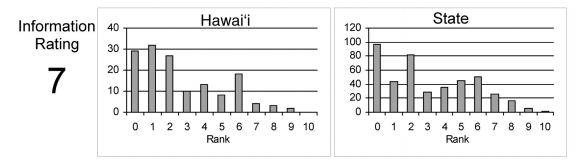
OVERALL RATING: Wailoa River, Hawai'i

Overall Rating: Rating is a combination of the <u>Total Watershed Rating</u> and the <u>Total Biological</u> Rating.



RATING STRENGTH: Wailoa River, Hawai'i

<u>Rating Strength:</u> Represents an estimate of the overall study effort in the stream and is a combination of the number of studies, number of different reaches surveyed, and the number of different survey types.



REFERENCES

- 1991. Fitzsimons, J.M. and R.T. Nishimoto. Behavior of Gobioid Fishes from Hawaiian Fresh Waters. Proceedings of the 1990 Symposium on Freshwater Stream Biology and Fisheries Management. 106-124.
- 1996. Font, W.F., Tate, D.C. and D.W. Llewellyn. Colonization of Native Hawaiian Stream Fishes by Helminth Parasites. Will Stream Restoration Benefit Freshwater, Estuarine, and Marine Fisheries? 94-111.
- 1996. Nishimoto, R.T. Recruitment of Goby and Crustacean Postlarvae into Hakalau Stream with Comments on Recruitment into an Outflow Canal (Wailihi "Stream"). Will Stream Restoration Benefit Freshwater, Estuarine, and Marine Fisheries? 148-151.

- 1997. Tate, D.C. The Role of Behavioral Interactions of Immature Hawaiian Stream Fishes (Pisces: Gobiodei) in Population Dispersal and Distribution. Micronesia (30) 1. 51-70.
- 1998. Smith, J.R. and J.M. Smith. Rapid acquisition of directional preferences by migratory juveniles of two amphidromous Hawaiian gobies, Awaous guamensis and Sicyopterus stimpsoni. Environmental Biology of Fishes, Vol. 53. 275-282.
- 2001. Englund. Native and Exotic Stream Organism Study Lower Wailoa River, Wapi'o Valley County of Hawai'i. Hawaii Biological Survey.
- 2006. Brasher, A.M.D., Lunton, C.D., Goodbred, S.L. and R.H. Wolff. Invasion Patterns Along Elevation and Urbanization Gradients in Hawaiian Streams. Transactions of the American Fisheries Society. 135. 1109-1129.
- 2006. Polhemus, D.A. Megalagrion Survey Notes in spreadsheet form.

Blank Page